GENASYS PROTECT EVACUATION AND REPOPULATION SOFTWARE APPLICATION

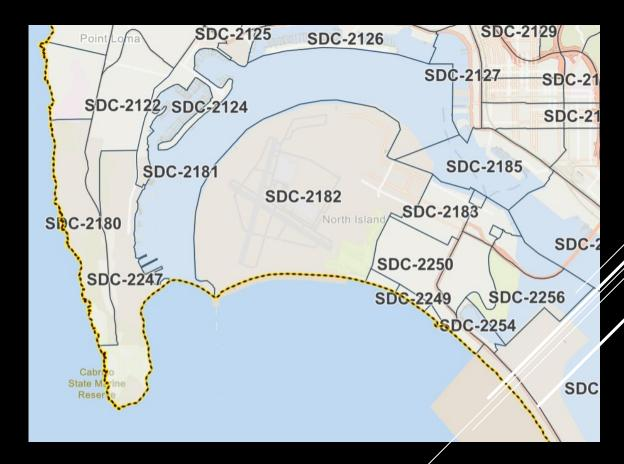
Program Objectives and System Guide

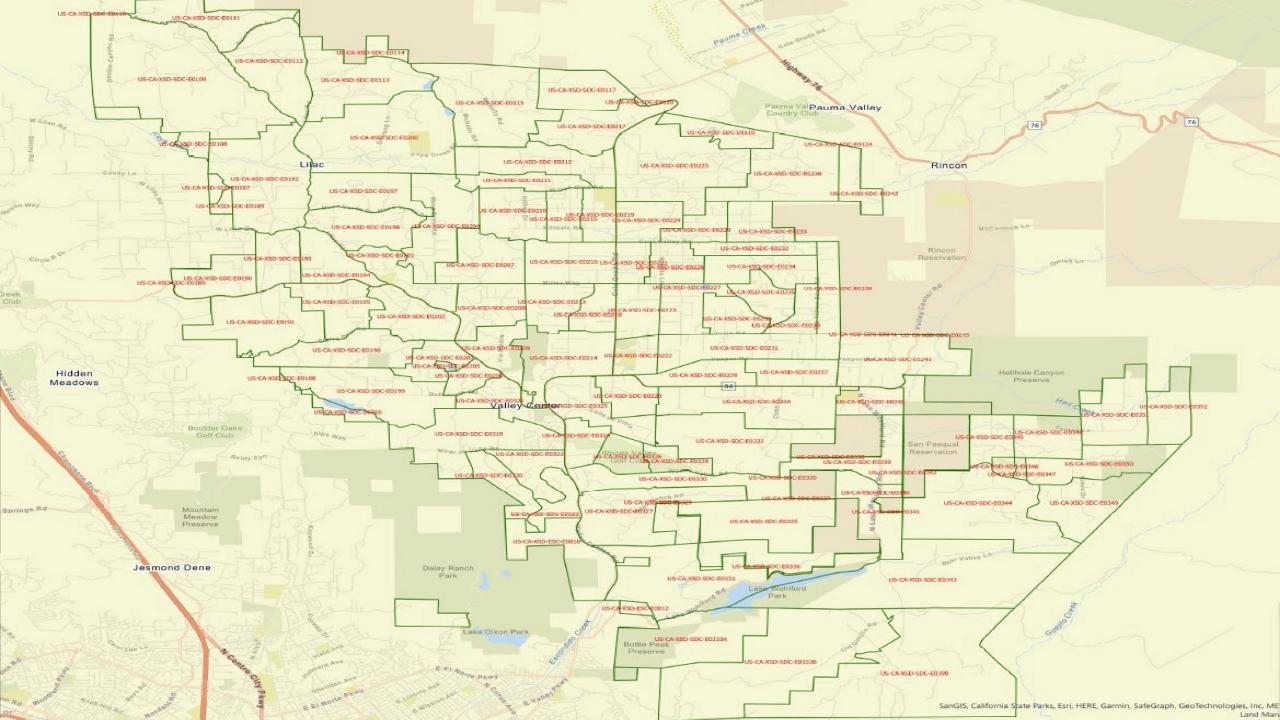
GENASYS PROTECT EVACUATION AND REPOPULATION SYSTEM

- > Evacuation Zones are created by Population Density
- > The system is designed to <u>not overwhelm road capacity</u>,
- Provides for More than One Way Out (When Possible)
- Evacuation Warnings and Orders are established at the Command Post by Law Enforcement and Fire Agencies
- Evacuations and Messages are Enacted by Law Enforcement (San Diego County Sheriff's)
- Wireless Messaging
- Genasys Protect App will Alert and give instructions
- Public Facing WebView Access (Maps, Evacuation Routes, Evacuation Points)
- > Repopulation when declared safe by all public safety and public service providers.
- > A Red Zone is Stay is Stay Out
- > A Green Zone is Go Home

GENASYS PROTECT SOFTWARE

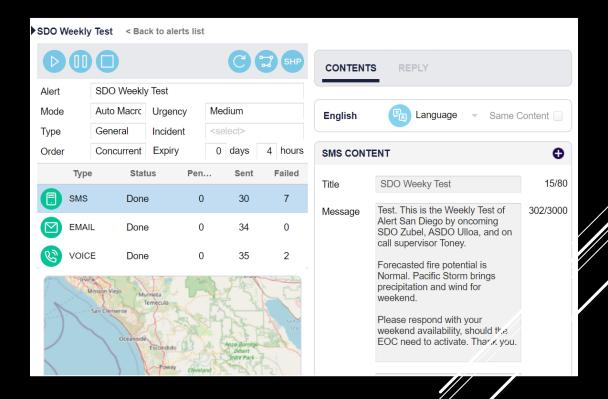
- Genasys Alert
 - Location-based alerting
 - Mass notification
 - ► Formerly Known as GEM
 - Multi Channel Communication
- ▶ Genasys EVAC
 - Geographic notification zones
 - ► Formerly Known as Zonehaven
 - Includes Public Website and Mobile App. Protect.Genasys.com

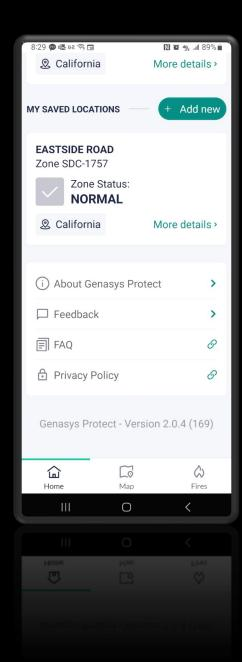




GENASYS ALERT -STATUS

- ► AlertSanDiego powered by Genasys Alert from October 16, 2023
- Replacement of Blackboard Connect
- ► Multi-channel contact
 - Voice
 - Text
 - Email
 - WEA
- Over 500k registrations
- Utilized for the January 22 flooding incident





GENASYS EVAC -STATUS

- Go-live date May 31
- Outstanding issues
 - Single Sign-on and Multi Factor authentication
 - Security issues and user management for multiple jurisdictions
 - Genasys Protect Zone Map
 - AlertSanDiego.org map
 - ▶ History
 - ► Map Box v. Esri map
 - ▶ Live layers provided by web services
 - Mobile app and public website
 - ► Mobile app linked on "Key Links" section of Alerts an Diego.org
 - Privacy Policy Private data collected for commercial purposes

ALERTING AND EVACUATION WC Field Evacuation Decision

Evacuation Unit

identifies evacuation zones

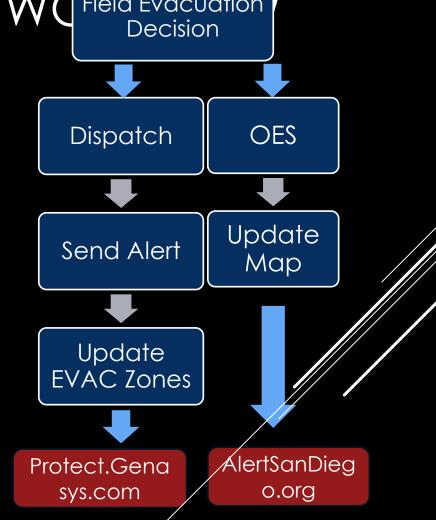
- Public mobile app
- Public or responder website
- Map books
- Evacuation Unit communicates to Dispatch
 - Radio/cell phone/website

Dispatch

- Prepares and sends message using Genasys Alert
- Updates public facing website using Genasys EVAC

OES

 Updates "Disaster Info" and public map on AlertSanDiego.org





PUBLIC MESSAGING

- ► The County Communications Office will take the lead on public information roll out
- Media press event
- County of San Diego "County News Center" story
- Social Media
- Assistance may be requested by other agency's PIO divisions

